
# Comprehensive Plan for

# **Burleigh County**









## Comprehensive Plan



#### **Table of Contents**

I. Introduction

II. Government

III. Residential Neighborhoods

IV. Parks and Recreation

V. Public Works

VI. Business and Industry

VII. Facilities and Services

VIII. Growth within Burleigh County

IX. Environment

Appendix A

Burleigh County Page 2 of 21

#### I. Introduction



#### **History**

Burleigh County has been guided by a Comprehensive Land Use Plan since 1980. Since then the Bismarck metropolitan area has been in a continual state of growth and expansion. However, the rural area and smaller communities within the County have experienced only minor changes in population during the same period of time. This rural to urban shift is typical of the

population trends in North Dakota. In addition to the rural to urban shift, the County has experienced extensive growth in rural subdivisions over the past decades, which have created a host of challenges for rural residents and local officials. The changing growth patterns have resulted in drainage problems and transportation issues that have led to a decision to update the Burleigh County Comprehensive Plan.

An attempt was made in 2008 to update the Burleigh County Comprehensive Plan. An extensive evaluation of the existing plan by both a Technical Advisory Committee and a Policy Advisory Committee was followed up by a series of Public Hearings which resulted in a document which included a large amount of planning data for the area and standard planning suggestions for area growth management. However, a majority of the County Board of Commissioners did not feel that the document met the needs of the County residents and it was not adopted. A copy of the un-adopted final draft of the Burleigh County Comprehensive Plan Update can be reviewed at the Burleigh County Building/Planning/Zoning office.

Burleigh County Page 3 of 21

#### **Current Update**

This Comprehensive Plan was developed in accordance with Section 11-33 of the North Dakota Century Code (NDCC) and establishes for the purposes of promoting health, safety, morals, public convenience, general prosperity, and public welfare. The plan applies to all areas under County zoning jurisdiction (see appendix A) within the following townships:



Burnt Creek	Lyman	Fort Rice
Menoken	Gibbs	Phoenix
Glenview	Hay Creek	Riverview
Lincoln	Crofte	

It should be stressed that cities or townships not listed above are in no way affected by this Plan; however, the plan is open-ended to include any other townships which choose to relinquish their zoning rights to Burleigh County. If they choose to do so they will automatically be included under this Plan.

When developing a comprehensive plan, a variety of topics may be addressed such as land use, transportation systems, parks, housing, community/economic development, and community facilities. These topics, and others, may be addressed in many



different ways; however, Burleigh County has chosen to address them in a manner established in NDCC. The Code describes a comprehensive plan as "a statement in documented text setting forth explicit goals, objectives, policies, and standards of the jurisdiction to guide public and private development within its control." This plan will focus on goals, objectives, and policies. The County standards will be addressed in other documents such as the County Zoning Ordinance and Board approved policies. In so choosing to present this plan in this manner, the County has decided to focus the document on areas of extreme importance to the County that deal with health, safety, and the public welfare.

Burleigh County Page 4 of 21

This Plan should be used as a guide when developing and implementing the County Zoning ordinances. The County Zoning ordinances, including the subdivision regulations, provide more detail about acceptable development, while the comprehensive plan goals and objectives provide policies that guide the daily decision-making process. Over time the character and needs of the County may change and a revised comprehensive plan should be prepared.

The North Dakota Century Code is very clear, and Burleigh County is in total support, that no part of this Plan shall be construed as prohibiting or restricting the use of any lands or buildings used for farming purposes.



Burleigh County Page 5 of 21

#### II. Government

"Increase the effectiveness of Goal:

> government decisions in order to improve the County's physical, social,

and economic environment."



and participate in public affairs.



- #2 Encourage public participation by utilizing the following: citizen advisory committees, public displays, public hearings and advertising.
- #3 Encourage both the public and County staff to meet and discuss various county policies, procedures, and ordinances in order to create a better understanding of county government.

Objective: #2 Promote cooperation among township, city, county and state governmental departments.

> Policy: #1 Encourage interdepartmental participation in joint township, city, county and state meetings.

> > #2 Review the consolidation of government offices to enhance "one stop shopping" for residents.

#3 Encourage the review and updating of departmental policies and procedures.

#4 Remain involved in various councils of government that serve Burleigh County, City of Bismarck, City of Lincoln, Morton County

and City of Mandan metropolitan areas.

#5 Encourage staff to establish and renew contacts with other governmental departments.

**Burleigh County** Page 6 of 21



Objective: #3

Emphasize a sound planning process as a means of managing future county growth in the most rational, efficient manner possible.

Policy #1

All future subdivision developments will be treated equally, with the County's best interest of primary concern.

- #2 Adopt a Comprehensive Plan and a Land Use Plan to guide the future growth within Burleigh County.
- #3 Continue the public notification of proposed land use changes to all levels of local government.

Objective: #4 Ensure that the County codes, ordinances and policies are amended as needed and kept up to date.

- Policy #1 Incorporate and promote beneficial zoning and platting innovations into the County Ordinances.
  - #2 By amendments, revise the Zoning Ordinance to reflect the changing goals and policies of the comprehensive plan.
  - #3 Revise the Zoning Ordinance as needed to include a clear explanation of allowed uses within each zoning district.
  - #4 Develop clear and understandable procedure for changes and amendments to plans
  - #5 Promote complementary city county zoning ordinance.

as well as ordinânces.



Burleigh County Page 7 of 21

Objective 5: Ensure that the County is prepared to address Emergency Management incidents.

Policy: #1

Review and update contingency plans for all hazards identified in the Burleigh County Multi-Hazard Mitigation Plan.



- Review and address opportunities for mitigation of potential damage, such as, prohibiting developments in areas of high flood probability.
- Encourage County Departments and Boards to review and update emergency policies and procedures.
- Ensure that all developments are established with the safety of current and future users in mind.



Burleigh County Page 8 of 21

#### III. Residential Neighborhoods

Goal: "Preserve property values and maintain an adequate stock and variety of housing."

Objective: #1 To ensure that the growth of new residential areas

and redevelopment of existing neighborhoods should be orderly, systematic, and consistent with the needs of the County.

Policy: #1 Encourage the development of vacant areas within, or near, a community's corporate limits (such as Menoken, Baldwin, etc.)

#2 Residential development, as needed, will be encouraged to locate within a cities' Urban Service Area.

#3 The County should make every effort to prevent discrimination in the housing market.

Objective: #2 Encourage the use of sound planning principles and modern practices in subdivision platting and housing development.

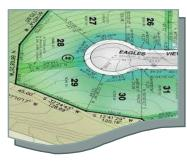
Policy: #1 Encourage the use of Planned Unit Development (PUD) techniques in residential development, such as consideration of the natural characteristics of the site.

#2 Local residential streets should be designed to fit the lay of the land, serve as access to abutting property, and discourage through traffic.

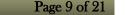
#3 Housing projects requiring extensive land modification should be discouraged.

#4 Builders and developers are encouraged to work closely with government to ensure that developments are consistent with applicable ordinances, plans, documents and adjacent land use.

Objective: #2



**Burleigh County** 



## Comprehensive Plan Residential Neighborhoods Cont'd

Objective: #3 Commercial development in neighborhoods should conform to the residential character of the area.

Policy: #1 Require adequate buffers as a transition between commercial and residential uses.

#2 Commercial zoning in residential neighborhoods should be considered only if the need for such zoning clearly exists.

#3 Discourage any uses which will substantially depreciate the surrounding residential land values or generate high traffic volumes.

#4 Discourage the expansion of commercial centers into the surrounding residential area.

#5 Encourage commercial uses to locate at major road intersections.



Burleigh County Page 10 of 21

#### IV. Parks and Recreation

Goal: "Conserve and expand the County's recreational and scenic areas, natural features, parks, and open

features, parks, and open spaces for the benefit and enjoyment of the public."



Objective: #1 To provide

public access to natural and scenic areas.

Policy: #1 Encourage bike trail/walkway easements in subdivision plats to ensure reasonable access to amenity areas.

#2 Encourage the Highway Department to work with State and Federal agencies and others to identify, construct, and maintain high quality roadway access points to the Missouri River.

Objective: #2 Preserve open space and natural features in private and public developments.

Policy: #1 Encourage the retention of natural features and the creation of recreation areas and open spaces in the design of subdivisions.

- #2 Encourage special provisions for the acquisition and maintenance of recreational easements within the County.
- #3 Preserve and enhance the historic, scenic, recreational and valuable natural and wildlife areas in the County.
- #4 Encourage the planting and maintenance of trees and vegetation throughout the county.



Burleigh County Page 11 of 21

Objective: #3 Adequate parks and recreation facilities should be provided to meet the needs of County residents.

Policy: #1 Encourage developers of subdivisions to designate land for public parks.

#2 The various County and City departments should work closely together in planning for future parks and recreational areas.

#3 Promote tourism by enhancing local features of interest.



Objective: #4 Discourage the conversion or sale of existing park and public open space lands to conflicting uses.

Policy: #1 Encourage the Park Board & Planning Commission to establish policies that support the maintenance and creation of existing parks & open spaces.



Burleigh County Page 12 of 21

#### V. Public Works

Goal:

"Establish a county-wide transportation system which provides the capacity to move people and material goods with maximum efficiency, comfort, and safety."



Objective: #1 Provide a safe and efficient roadway system.

Policy: #1 Maintain roadway quality, ensure adequate road widths and surface conditions to serve present and forecasted traffic demands.

- #2 Require sufficient road right-of-way widths, from developer initiated subdivisions, at the time of initial subdivision approval.
- #3 Require subdivisions to provided multiple access points in order to ensure emergency entrance and egress for residents and emergency vehicles.
- #4 Encourage rural subdivisions to locate in areas presently served by roads which can accommodate the additional traffic load.
- #5 Require developers to provide paved roadway access to the existing paved highway system.

Objective: #2 Coordinate the master planning of all roads within the County.



Policy: #1 Roads in rural subdivisions shall be dedicated for public use, unless an exception is granted by the County Commission.

- #2 Roads in subdivisions will be platted to conform with existing road master plans.
- #3 Encourage the formation of special assessment districts to pave roadways within rural subdivisions.

Burleigh County Page 13 of 21

# Goal: "Encourage the development of high quality water supply systems to all residents of the County."

Objective: #1 Provide a safe, high quality water supply.

Policy: #1 Coordinate new development proposals with rural water system resources.

Where appropriate, work with the rural water system to coordinate future land use and roadway infrastructure plans with rural water system expansion plans.

#3 Avoid development in areas with poor water supply or quality.



Burleigh County Page 14 of 21

#### VI. Business and Industry

Goal: "Maintain a balanced and sustained growth of commercial, industrial and manufacturing development in the County."



Objective: #1 Enhance and

diversify Burleigh County's economy

Policy: #1 Coordinate plans to ensure an adequate supply of industrial and commercial land in appropriate locations.

#2 Emphasize the importance of agriculture-related industries and businesses.

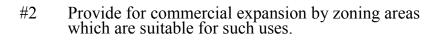
#3 Encourage workforce development and training efforts to retain a viable workforce for economic growth.

#4 Maintain a high level of environmental integrity while considering industrial and commercial development.

#5 Consider the potential for an expanded tourism industry in land use and transportation decisions.

Objective: #2 Promote the quality growth of commercial uses.

Policy: #1 Eliminate unneeded or inappropriate commercial zoning.




#3 Ensure that all commercial development provides adequate off street parking spaces, circulation patterns, and loading access.

#4 Commercial facilities should be designed to enhance the appearance of the surrounding area.

#5 Buffers should be provided between commercial development and adjacent land uses.

#6 Discourage commercial uses which will interfere with the flow of traffic.



Burleigh County Page 15 of 21

## Comprehensive Plan

#### Business and Industry Cont'd

Objective: #3 Promote the quality growth of manufacturing and industrial uses.

Policy: #1 Encourage industry to locate in planned manufacturing and industrial parks.

#2 Manufacturing and industrial uses should be located conveniently to transportation facilities.

#3 Buffers shall be provided between manufacturing and industrial development and adjacent land uses.

#4 Ensure that sufficient off street parking and loading space is provided.

#5 Encourage the screening of outside storage of material and equipment.



Burleigh County Page 16 of 21

#### VII. Facilities and Services



Goal:

"Develop and maintain the facilities and services to meet the County's cultural, educational, health, and social needs."

Objective: #1

Provide the necessary health care and educational services and facilities for area residents.

Policy: #1

Health care facilities should be located so as to permit convenient access from the surrounding area.

Objective: #2

Maintain a level of police and fire protection to meet the security needs of the County's citizens.

Policy: #1

Encourage the coordination\_of local law enforcement operations when feasible.

#2

Permit a level of rural development that will not strain the County's ability to provide adequate police and fire protection.



Objective: #3

Provide a level of governmental services as needed by County residents

Policy: #1

Governmental facilities should be located so as to allow convenient access from the surrounding area.

#2 Encourage rural water systems outside the County's communities.

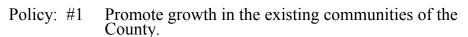
Burleigh County Page 17 of 21

#### VIII. Growth Within Burleigh County

Goal: "Encourage orderly development in Burleigh County."

Objective: #1 Discourage high density development beyond the

corporate limits of the communities of the County.



- #2 Assure that residential subdivisions, beyond a community's service area are rural in nature.
- #3 Promote an understanding of rural services and how they differ from urban services.
- #4 Discourage new subdivisions which require new or upgraded public thoroughfares.
- #5 The County will encourage future development to locate within or near existing cities in order to provide for orderly growth within the County. Burleigh County will continue to emphasize its agricultural economic base.

Objective: #2 Establish guidelines for managing new development.

Policy: #1 The Planning Commission should take the following items into account before approving a new development:

a. Is the area more economically viable for agricultural use?

b. The proposed development should not place an undue burden upon the local government to provide services (schools, police, fire, etc.)

c. The proposal should not result in significant water or air pollution.

d. The proposal should have good quality water available.

e. The proposal should not cause unreasonable. highway congestion or unsafe conditions.

f. The proposal should not have significant adverse effects on the scenic or natural beauty of the area, historical sites, or rare and irreplaceable natural areas.





Burleigh County Page 18 of 21

### Comprehensive Plan-Growth Within Burleigh Co Cont'd



g. The proposal is not located in a floodway.

h. The structure located in the proposal should be elevated if lying within a flood plain.

i. The proposal should not require new or upgraded thoroughfares to serve the area.

j. Access onto major roads should be limited.

k. The proposal conforms to all applicable ordinances.

1. The applicant demonstrates there is a sufficient demand or need for additional development.

m. The proposal should address all storm water issues by establishing drainage easements, storm water runoff elevations, and building setback lines from drainage easements.

n. If storm water easements are established within the subdivision, a special assessment district should be considered to ensure the long-term performance.

Objective: #3 Areas urban in character are encouraged to become annexed to the adjacent municipality.

Policy: #1 Plats may be approved with the understanding that they should be annexed as a city's corporate limits expand.

#2 City limits should be comprehensively extended as extension of municipal services become feasible and desirable to all parties involved.

Objective: #4 Plan and construct public services to guide development patterns.

Policy: #1 Discourage development from locations which will substantially increase public service costs.

#2 Encourage rural water and central sewer service to be installed in all communities of the County.

#3 Small lot development shall not be allowed outside incorporated areas unless it provides for utility service equivalent to urban standards.



Burleigh County Page 19 of 21

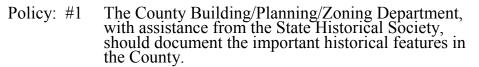
#### IX. Environment

Goal: "Emphasize environmental consideration as a major factor in the decision making process."

Objective: #1

Identify and preserve important

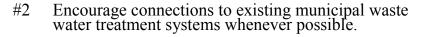
natural and historic features in Burleigh County.



- #2 Developers will be encouraged to retain the natural site characteristics in their subdivisions.
- #3 Preservation of historic and natural features will be important as part of the development review process.

Objective: #2 Protect the quality of water resources.

Policy: #1 Ensure proper septic drain field design and operations for rural lots and for community (shared) waste water treatment systems.



- #3 Protect or establish vegetation buffers along rivers, creeks, and bodies of water to improve water quality and prevent erosion.
- #4 Protect wetlands and aquifer recharge areas from pollution.
- #5 Continue collaboration and coordination with the Burleigh County Water Resource District with respect to drainage issues and new development.

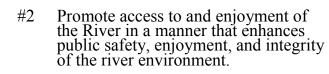


Burleigh County Page 20 of 21

Objective: #3 Protect the Missouri River Corridor.

Policy: #1

Identify the desired level of public access to the Missouri River and work toward preservation and creation of access at that level.







Burleigh County Page 21 of 21

# **Appendix A**



Burleigh County Page 1 of 3